

### **AGENDA**

- Background and State Laws
- Map Approval Process Workflow
- Outreach Efforts:
  - Redistricting Website & Video
  - Redistricting Tools & Survey
- Tentative Redistricting Project Schedule

## WHAT IS REDISTRICTING?

After the federal census, electoral district boundaries, including Supervisorial District boundaries, will be redrawn all over the nation to balance the populations in each district based on the census data.

Since the County's last redistricting effort in 2011, several bills were passed which require that certain conditions are met throughout the redistricting process.

The Planning Commission's role as the Advisory Redistricting Commission and the County's approval of district boundaries are only for Supervisorial Districts. Cities will be conducting their own redistricting process for city boundaries.

## STATE LAWS

#### **AB 849**

• Fair Maps Act - Allows jurisdictions to establish an Advisory Redistricting Commission and requires that entities are transparent (must hold at least four public hearings/requirements for a dedicated redistricting webpage).

#### **SB 1108**

• A person who is an elected official of the local jurisdiction, or a family member, staff member, or paid campaign staff of an elected official of the local jurisdiction, shall not be appointed to serve on the Commission.

#### **AB 1276**

• Defines when new boundaries must be adopted. For County of Riverside: December 15, 2021.

# Riverside County

# **2021 Redistricting Framework**

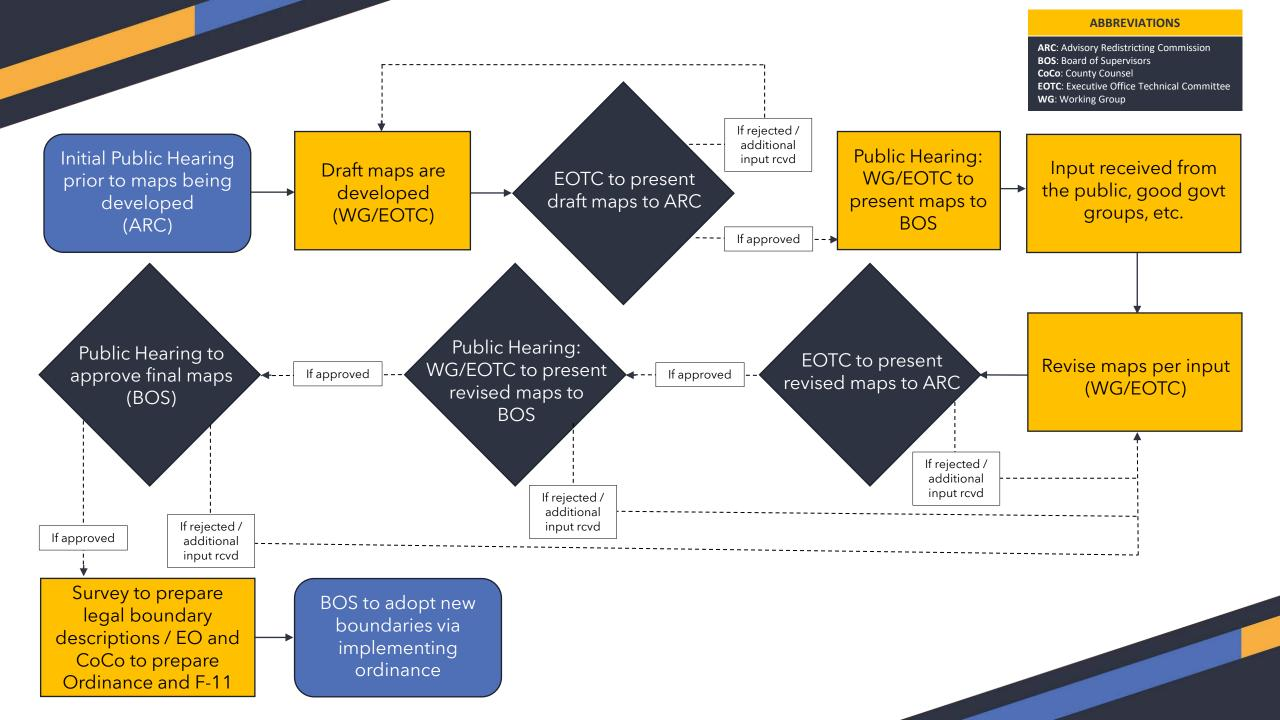
## **Board of Supervisors**

**Advisory Redistricting Commission** (Planning Commission)

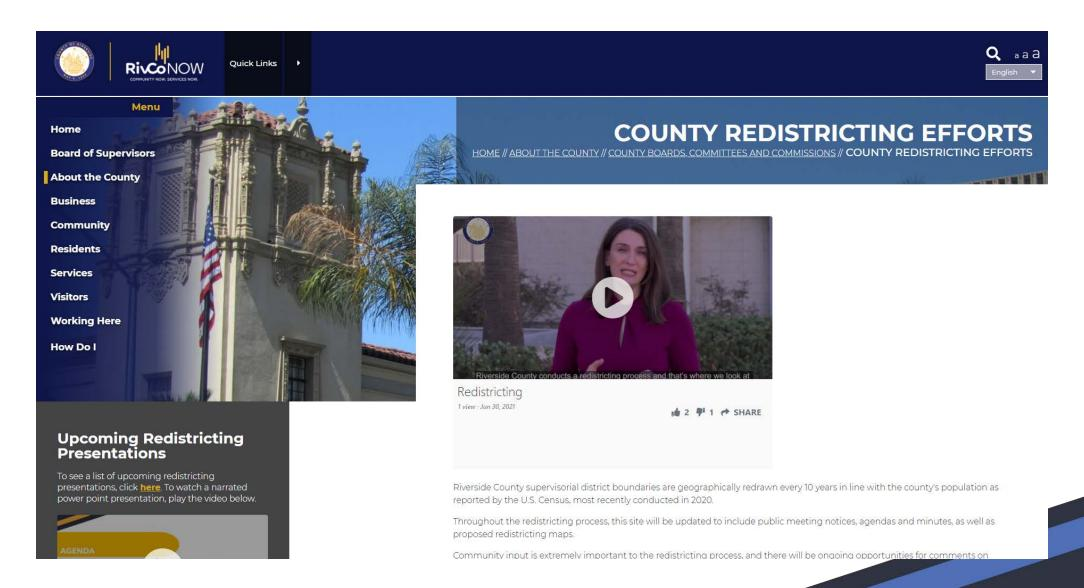
**Executive Office Technical Committee** 

**Working Groups** 





# Redistricting Website & Video



# Redistricting Survey

## **Link:** Redistricting Survey

#### Riverside Redistricting Survey

Riverside County wants to hear from you: Riverside County is beginning the process oprocess happens every ten years after the rinvite you to submit this survey to help info

The County of Riverside is subject to Government Code section 6250, et si information, including personal contabe considered a public record subjec

#### Directions:

All personal information listed on this survice County's public record. Answer the questic tool to show the boundaries of your commuse the drawing tool.

#### Name

Optional, subject to disclosure on public re

What do you consider important about your community?

(Key Consideration)				
Safety & Security				
Availability of Services (ex. Healthcare, Shopping, Sc				
Parks and Green Space				
O Economic Opportunities				
Sense of Belonging				
O Other				
Are there nearby areas you want to be in a dist				
O No				


#### Draw one area you want included in a district.

For more than one area please submit multiple forms. **Use the help** <u>link</u> **to learn how to use the drawing tool.** 

+ Find ad	ddress or place	an Bernardino	No Service Ser	200
ario	30485	Grand Terrace Redl	ands	S S
O IIno	Mira Loma	Riverside		
[]		Moreno Valley	The Badlands	Beaumont
Coro	ina		F San Jan	
The.	17. J. S.	Perris Valley	San Vacinio La	
~		ity, UC Riverside, City of More	no Valley, County	Powered by Es
~	S   Loma Linda Universi	ity, UC Riverside, City of More	no Valley, County	Po

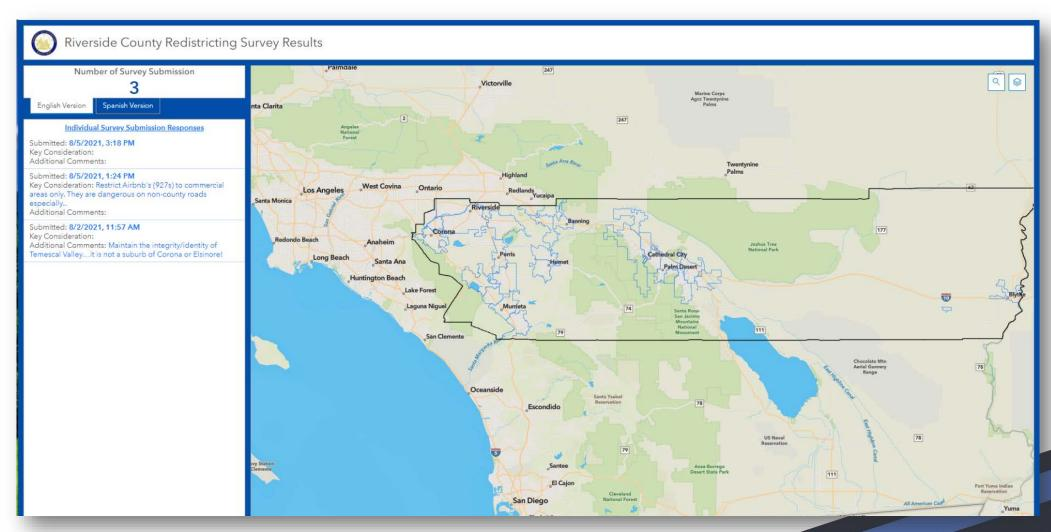
#### Comments, what is important to you?

Optional, subject to disclosure on public request.



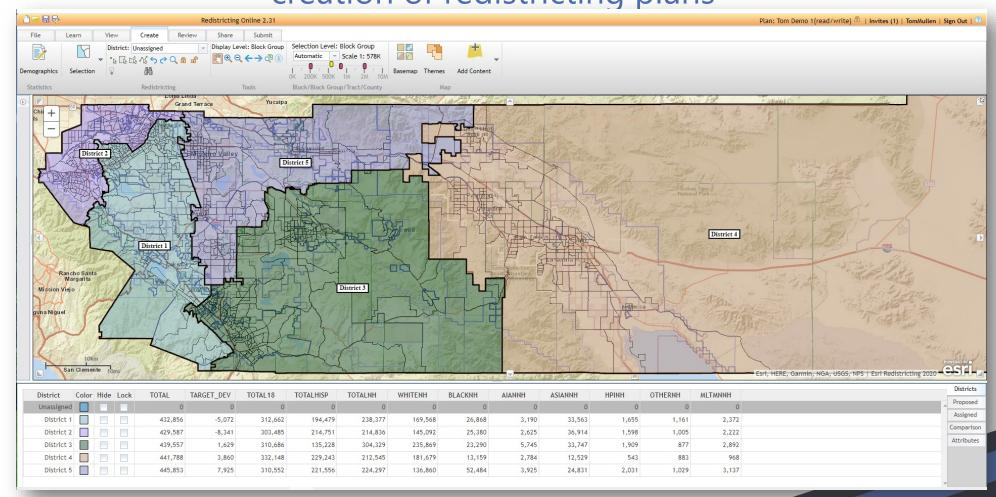
# Redistricting Survey Results

Link: Redistricting Survey Dashboard



# Redistricting Application

ESRI Redistricting, a web-based licensed software application, enables the creation of redistricting plans



Tentative Redistricting Project Schedule					
Outreach	Start	Finish			
Redistricting Website Go-Live w/ Informative Video for the Public	Completed: December 30, 2020				
Multi-Pronged Bi-Lingual Outreach Effort: Social Media, Press Releases, Supervisorial Newsletters and Websites	March 31, 2021	December 15, 2021			
Municipal Advisory Committee Informative Presentations	February 8, 2021	August 19, 2021			
Community of Interest Public Input Meetings	August 31, 2021	September 30, 2021			
Map Development/Adoption	Start	Finish			
Advisory Redistricting Committee (ARC) Meetings	December 2, 2020	December 1, 2021 (if necessary)			
Redistricting GIS Software Procurement, Installation, Testing	March 31, 2021	July 31, 2021			
Receive 2020 Census Data from State; Develop Initial Maps	September 30, 2021	October 14, 2021			
Public Hearings	August 18, 2021	December 14, 2021			
Board of Supervisors (BOS) Tentative Adoption of Final Map	November 23, 2021				
Create and Record Legal Descriptions (Draft Ordinance)	November 23, 2021	December 3, 2021			
BOS Final Adoption of Map, Demographics and Legal Descriptions with Ordinance	December 7, 2021				
Ordinance 2 <sup>nd</sup> Reading and Adoption	December 14, 2021				
Legislative Deadline to Adopt Map, Demographics and Legal Descriptions	December 15, 2021				

# Redistricting Information & Public Feedback Mechanisms

Riverside County Redistricting Website: <u>Link</u>

**Redistricting Survey:** *Link* 

Redistricting Email Inbox: RIVCORedistricting@rivco.org

Mail: Riverside County Executive Office

4080 Lemon St. 4th Floor

Riverside, CA. 92501

# QUESTIONS?