



Tuesday, September 28, 2021

Presented by: Executive Office Technical Committee

AGENDA

- Background and State Laws
- Map Approval Process Workflow
- Outreach Efforts:
 - Redistricting Website & Video
 - Redistricting Tools & Survey
- Redistricting Project Schedule

WHAT IS REDISTRICTING?

After the federal census, electoral district boundaries, including Supervisorial District boundaries, will be redrawn all over the nation to balance the populations in each district based on the census data.

Since the County's last redistricting effort in 2011, several bills were passed which require that certain conditions are met throughout the redistricting process.

The Planning Commission's role as the Advisory Redistricting Commission and the County's approval of district boundaries are only for Supervisorial Districts. Cities will be conducting their own redistricting process for city boundaries.

STATE LAWS

AB 849

• Fair Maps Act - Allows jurisdictions to establish an Advisory Redistricting Commission and requires that entities are transparent (must hold at least four public hearings/requirements for a dedicated redistricting webpage).

SB 1108

• A person who is an elected official of the local jurisdiction, or a family member, staff member, or paid campaign staff of an elected official of the local jurisdiction, shall not be appointed to serve on the Commission.

AB 1276

• Defines when new boundaries must be adopted. For County of Riverside: December 15, 2021.

$\underline{CALIFORNIA\ REDISTRICTING\ SUMMARY-SUPERVISORIAL\ DISTRICTS}$

CRITERIA TO BE APPLIED	 Equal Population of each district required to closest extent possible Federal Law & State Law, as set forth below, must be followed Population to be adjusted to count immates incarcerated at state correctional facilities individuals to their last known home address, not their prison address Geographic Continuity that respects the contiguous boundaries. For example, areas that meet only at the points of adjoining corners are not contiguous and areas that are separated by water and not connected by a bridge, tunnel, or regular ferry service are not contiguous. Preserve Communities of Interest to the extent practicable. A "community of interest" is a population that shares common social or economic interests that should be included within a single supervisorial district for purposes of its effective and fair representation. Respect Geographic Integrity of a city or census designated place to the extent practicable. Boundaries Shall Be Easily Identified by Residents meaning that to the extent practicable, districts shall be bounded by natural and artificial barriers, including streets. Geographic Compactness should be encouraged to the extent practicable, where it does not conflict with previous criteria, and in a manner to ensure that nearby areas of population are not bypassed in favor of more distant populations.
------------------------	--

PROHIBITED CRITERIA

 Favoritism Is Prohibited for the purpose of favoring or discriminating against a political party, incumbents or political candidates.

Riverside County 2021 Redistricting Framework

Board of Supervisors

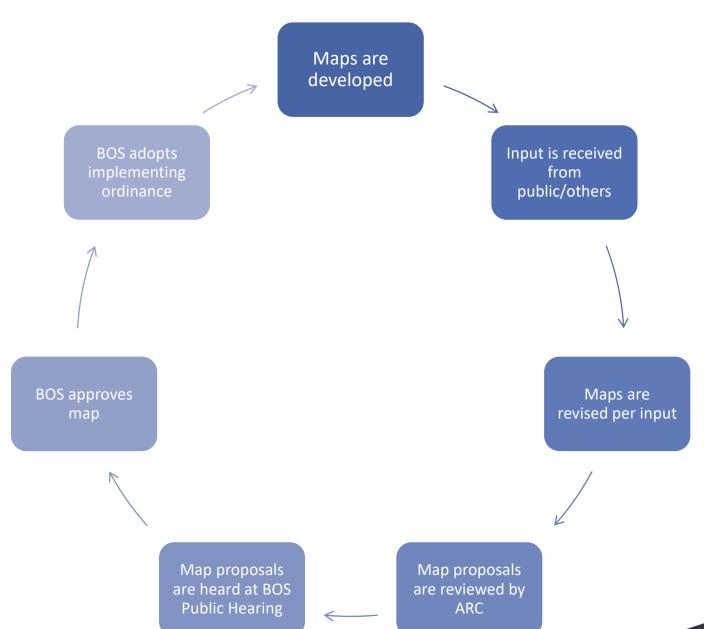
Advisory Redistricting Commission (Planning Commission)

Executive Office Technical Committee

Working Groups



REDISTRICTING PROCESS

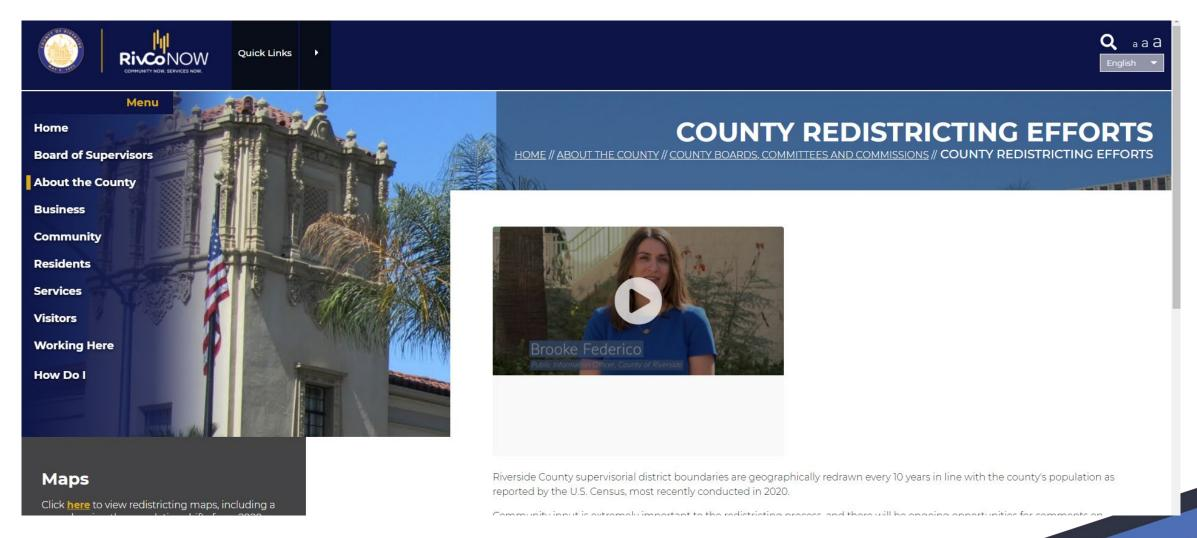


ABBREVIATIONS

ARC: Advisory Redistricting Commission

BOS: Board of Supervisors

REDISTRICTING WEBSITE & VIDEO



REDISTRICTING SURVEY

Riverside Redistricting Survey

Riverside County wants to hear from you: Riverside County is beginning the process process happens every ten years after the r invite you to submit this survey to help info

The County of Riverside is subject to government Code section 6250, et so information, including personal contabe considered a public record subject

Directions:

All personal information listed on this survice County's public record. Answer the questic tool to show the boundaries of your commuse the drawing tool.

Name

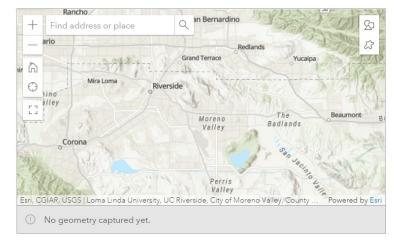
Optional, subject to disclosure on public re

What do you consider important about your community?

(Key Consideration)		
Safety & Security		
Availability of Services (ex. Healthcare, Shopping, Sc		
Parks and Green Space		
C Economic Opportunities		
Sense of Belonging		
O Other		
Are there nearby areas you want to be in a dist		
O No O Yes		

Draw one area you want included in a district.

For more than one area please submit multiple forms. **Use the help** <u>link</u> **to learn how to use the drawing tool.**

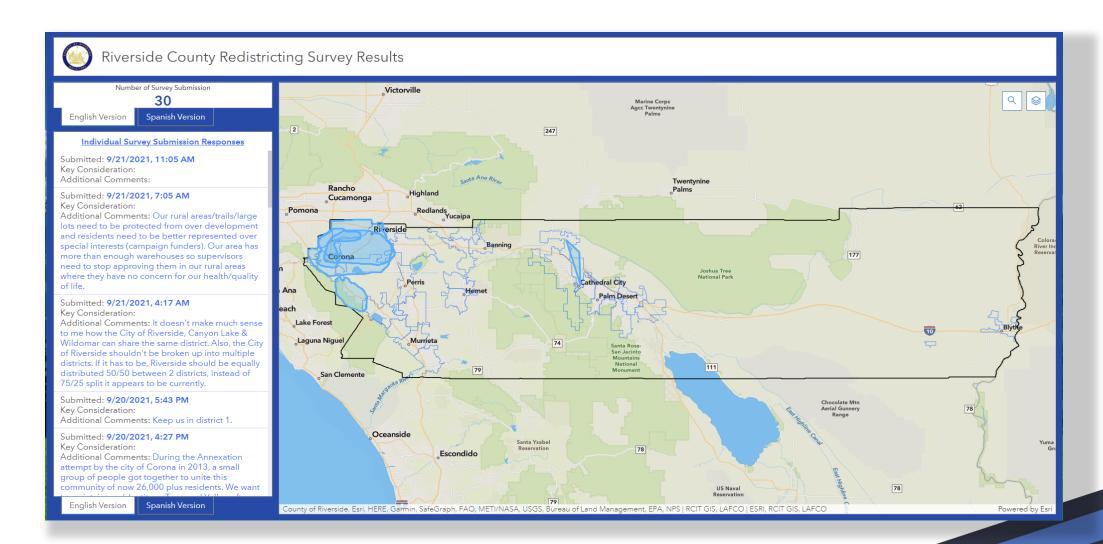


Comments, what is important to you?

Optional, subject to disclosure on public request.



REDISTRICTING SURVEY RESULTS



REDISTRICTING INFORMATION & PUBLIC FEEDBACK MECHANISMS

Riverside County Redistricting Website

Redistricting Survey

Redistricting Email Inbox: RIVCORedistricting@rivco.org

Mail: Riverside County Executive Office

4080 Lemon St. 4th Floor

Riverside, CA. 92501

2020 POPULATION

Riverside County Population Change 2010 to 2020

Race/Ethnicity	2010	2020	Growth	% Growth
Total Population	2,189,641	2,418,185	228,544	10.4%
Age 18 plus	1,569,533	1,832,505	262,972	16.8%
White alone, Not Hispanic	869,068	788,235	(80,833)	-9.3%
Black or African American alone, Not Hispanic	130,823	146,762	15,939	12.2%
American Indian and Alaska Native alone, Not Hispanic	10,931	11,960	1,029	9.4%
Asian alone, Not Hispanic	125,921	164,889	38,968	30.9%
Native Hawaiian and Other Pacific Islander alone, Not Hispanic	5,849	6,767	918	15.7%
Some other race alone, Not Hispanic	3,682	12,365	8,683	235.8%
Two or more races, Not Hispanic	48,110	84,912	36,802	76.5%
Hispanic/ Latino	995,257	1,202,295	207,038	20.8%

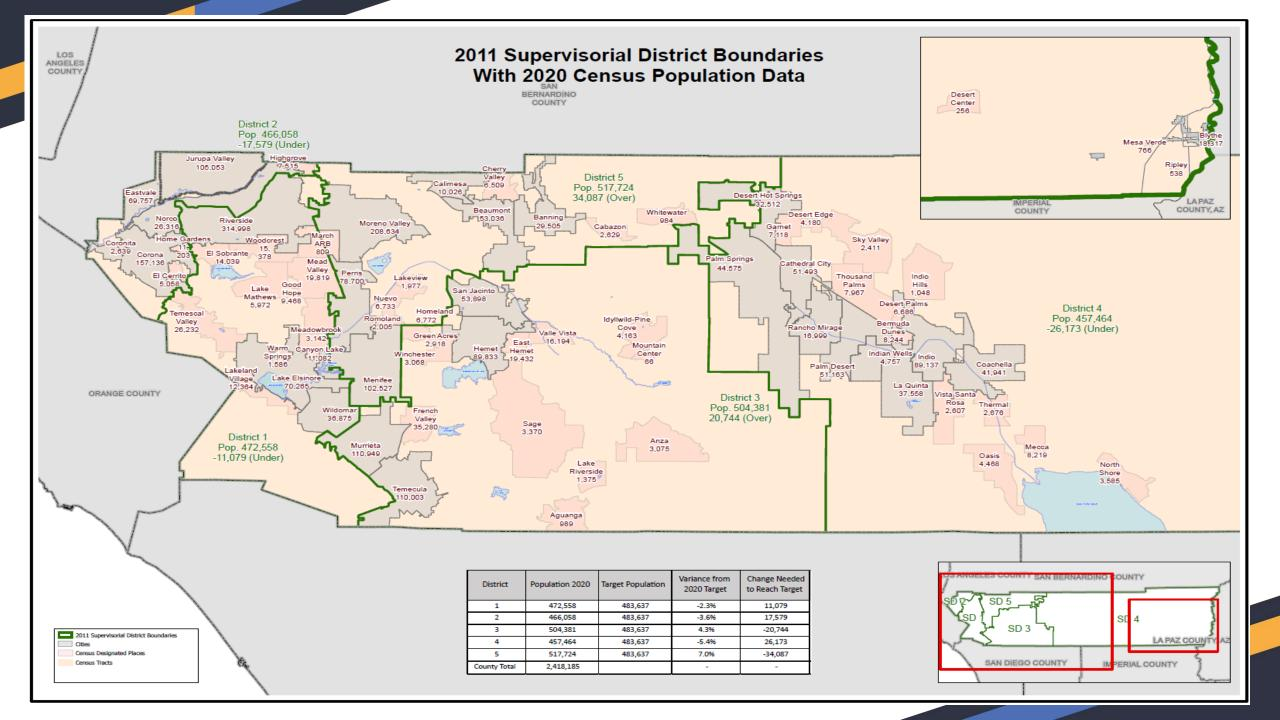
Source: US Census

2020 POPULATION

Riverside County Population 2020 by Age, Race/Ethnicity

Race/Ethnicity	2020	% of the Total
Total Population	2,418,185	
Age 18 plus	1,832,505	75.8%
White alone, Not Hispanic	788,235	32.6%
Black or African American alone, Not Hispanic	146,762	6.1%
American Indian and Alaska Native alone, Not Hispanic	11,960	0.5%
Asian alone, Not Hispanic	164,889	6.8%
Native Hawaiian and Other Pacific Islander alone, Not Hispanic	6,767	0.3%
Some other race alone, Not Hispanic	12,365	0.5%
Two or more races, Not Hispanic	84,912	3.5%
Hispanic/ Latino	1,202,295	49.7%

Source: US Census



SCHEDULE

ARC Meeting	County BOS Public Hearing
August 18, 2021 (Public Hearing)	
September 22, 2021	September 28, 2021
October 6, 2021	October 19, 2021 (Special Mtg)
November 3, 2021	November 9, 2021
	Target Adoption: December 7, 2021

QUESTIONS?